

Draft Transportation Improvement Program FISCAL YEARS 2020/21 – 2024/25

St. Johns Civic Roundtable May 11, 2020

PLAN • FUND • MOBILIZE

Responsibility

Developed annually, the Transportation Improvement Program (TIP) is the short range transportation plan for the urbanized area.



Scheduled Public Meetings

- City of Jacksonville Citizens Planning Advisory Committees (CPAC's).
- City of Jacksonville's TEU Committee
- Board of County Commissioners in St. Johns, Nassau and Clay Counties.
- Cities of Atlantic Beach, Neptune Beach, Jacksonville Beach
- Cities of St. Augustine and St. Augustine Beach.
- Cities of Fernandina Beach, Green Cove Springs, and Keystone Heights
- Towns of Callahan, Hilliard, Hastings, Baldwin and Orange Park
 North Florida TPO

Public Meeting

<u>Wednesday - May 27, 2020</u>

4 - 5 p.m.

The meeting may be virtual.



Approval Date

<u>June 11, 2020</u>

North Florida TPO

10 a.m.

980 North Jefferson St.



I-95 (SR 9) FROM INT'L GOLF PKWY TO DUVAL CL 4240264



| Wo | rk Summary | ADD LAN RECONS | | | | | |
|----------|----------------|-------------------|---------|---------|---------|-------------|-------------|
| Lea | d Agency: | FDOT | | Length: | 4.682 | | |
| Phas | Fund Source | 2020/21 | 2021/22 | 2022/23 | 2023/24 | 2024/25 | Total |
| e ROW | BNIR | 4,410,515 | 0 | 0 | 0 | 0 | 4,410,515 |
| ROW | ACNP | 2,665,342 | 11,722 | 908,962 | 0 | 0 | 3,586,026 |
| DSB | ACNP | 0 | 0 | 0 | 0 | 49,580,850 | 49,580,850 |
| DSB | LF | 0 | 0 | 0 | 0 | 171,664 | 171,664 |
| DSB | DI | 0 | 0 | 0 | 0 | 46,532,428 | 46,532,428 |
| DSB | GMR | 0 | 0 | 0 | 0 | 77,220,000 | 77,220,000 |
| RRU | LF | 0 | 0 | 0 | 0 | 3,600,056 | 3,600,056 |
| PE | ACNP | 0 | 0 | 0 | 0 | 2,204,516 | 2,204,516 |
| RRU | ACNP | 0 | 0 | 0 | 0 | 2,000,000 | 2,000,000 |
| DSB | STED | 0 | 0 | 0 | 0 | 102,812,369 | 102,812,369 |
| Total | _ | 7,075,857 | 11,722 | 908,962 | 0 | 284,121,883 | 292,118,424 |

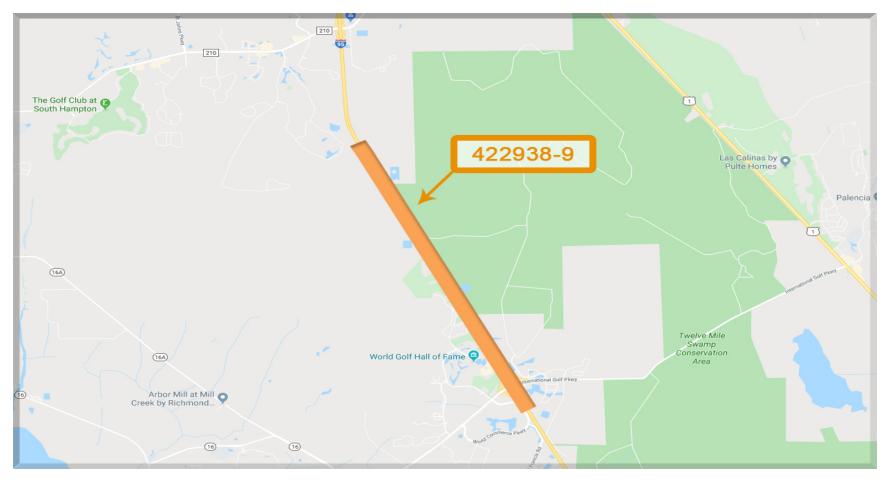
SIS

 Prior Cost < 2020/21:</th>
 30,993,656

 Future Cost > 2024/25:
 2,740,000

 Total Project Cost:
 325,852,080

I-95 (SR 9) FROM SOUTH OF INTERNATIONAL GOLF PKWY TO SOUTH OF SR 23 INTERCHANGE FPI: 422938-9, ADD LANES & RECONSTRUCT CONSTRUCTION IN 2023



I-95 (SR 9) FROM SR 207 TO INTL GOLF PARKWAY SIS 4346151



| Wor | rk Summa | ry: RESURI | ACING | | | | |
|-------|----------------|------------|---------|---------|---------|---------|------------|
| Lea | d Agency: | FDOT | | Length: | 12.086 | | |
| Phase | Fund Source | 2020/21 | 2021/22 | 2022/23 | 2023/24 | 2024/25 | Total |
| CST | ACNP | 31,149,014 | 0 | 0 | 0 | 0 | 31,149,014 |
| Total | - | 31,149,014 | 0 | 0 | 0 | 0 | 31,149,014 |

Prior Cost < 2020/21: 3,010,315 Future Cost > 2024/25: 0 Total Project Cost: : 34,159,329

I-95 (SR-9) @ SR-16 INTERCHANGE



| Wor | rk Summary | : INTERC LANES | HANGE - ADD | | | | |
|-------|----------------|-------------------|-------------|---------|---------|---------|-----------|
| Lea | d Agency: | FDOT | | Length: | 1.230 | | |
| Phase | Fund Source | 2020/21 | 2021/22 | 2022/23 | 2023/24 | 2024/25 | Total |
| CST | ACSU | 1,476,154 | 0 | 0 | 0 | 0 | 1,476,154 |
| CST | GFSU | 2,649,731 | 0 | 0 | 0 | 0 | 2,649,731 |
| CST | SU | 2,619,084 | 0 | 0 | 0 | 0 | 2,619,084 |
| CST | SA | 88,236 | 0 | 0 | 0 | 0 | 88,236 |
| CST | CIGP | 513,000 | 0 | 0 | 0 | 0 | 513,000 |
| Total | | 7,346,205 | 0 | 0 | 0 | 0 | 7,346,205 |

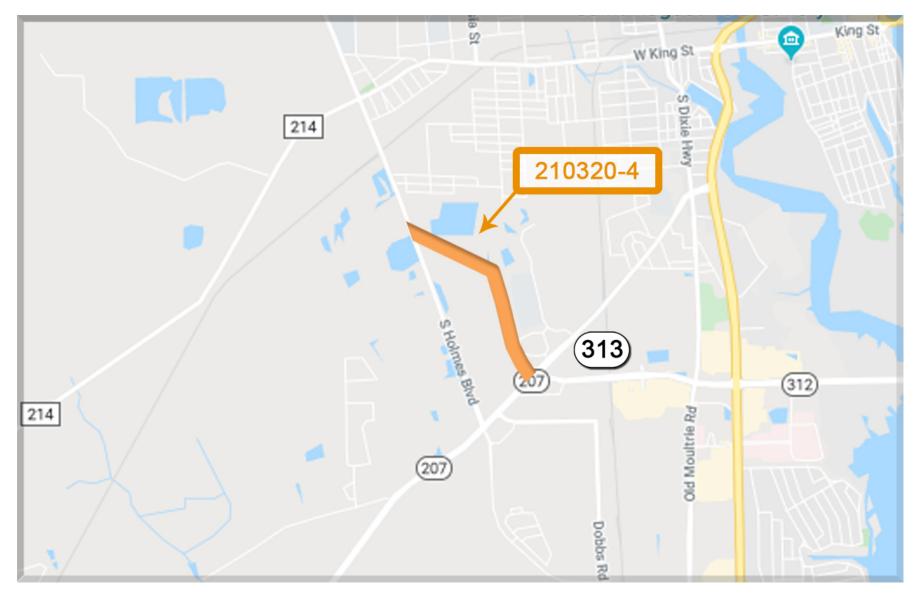
4346152

SIS

| Prior Cost < 2020/21: | 0 |
|------------------------|------|
| Future Cost > 2024/25: | 0 |
| Total Project Cost: | 7.34 |

0 7,346,205

<u>SR 313</u> FROM SR 207 TO S. HOLMES BLVD FPI: 210230-4, NEW ROAD CONSTRUCTION CONSTRUCTION IN 2022



AVENIDA MENENDEZ (SR A1A) FROM KING ST TO CASTILLO SAN MARCOS 4435541 Non-SIS



| Work Summary: | | TRIAN SAFETY VEMENT | , | | | |
|----------------------|---------|------------------------|---------|---------|---------|-----------|
| Lead Agency: | FDOT | | Length: | .421 | | |
| Fund Phase Source | 2020/21 | 2021/22 | 2022/23 | 2023/24 | 2024/25 | Total |
| CST CM | 0 | 1,360,863 | 0 | 0 | 0 | 1,360,863 |
| Total | 0 | 1,360,863 | 0 | 0 | 0 | 1,360,863 |

Prior Cost < 2020/21: 335,221 Future Cost > 2024/25: 0 Total Project Cost: : 1,696,084

KING STREET (SR 5A) FROM MALAGA ST TO AVENIDA MENENDEZ (SR A1A) 4308971 Non-SIS



| Work Summary: DRAINAGE IMPROVEMENTS | | | | | | | |
|--|------------------|-------------|-------------|----------------------------------|-------------|-------------|----------------------------------|
| Lea | d Agency: | FDOT | | Length: | 0.599 mi | | |
| Phas e | Fund Source | 2020/21 | 2021/22 | 2022/23 | 2023/24 | 2024/25 | Total |
| ROW | DS | 23,830 | 0 | 0 | 0 | 0 | 23,830 |
| RRU CST CST | LF DIH DDR | 0 0 0 | 0 0 0 | 400,056 364,351 10,857,488 | 0 0 0 | 0 0 0 | 400,056 364,351 10,857,488 |
| Total | | 23,830 | 0 | 11,621,895 | 0 | 0 | 11,645,725 |

| Prior Cost < 2020/21: | 2,503,055 |
|------------------------|------------|
| Future Cost > 2024/25: | 0 |
| Total Project Cost: : | 14,148,780 |

US 1 (SR 5) FROM SR 207 TO CITY GATES



| Y GA | TES | | 4361681 | | | Non-SI | S |
|------------|----------------|------------------------|---------|---------|----------|---------|------------------------|
| Wor | k Summary | : RESURF | ACING | | | | |
| Lea | d Agency: | FDOT | | Length: | 3.267 mi | | |
| Phase | Fund Source | 2020/21 | 2021/22 | 2022/23 | 2023/24 | 2024/25 | Total |
| CST | SL | 557,430 | 0 | 0 | 0 | 0 | 557,430 |
| CST | SA | 1,005,286 | 0 | 0 | 0 | 0 | 1,005,286 |
| CST CST | DDR NHRE | 7,352,711 3,865,851 | 0 0 | 0 0 | 0 0 | 0 0 | 7,352,711 3,865,851 |
| Total | | 12,781,278 | 0 | 0 | 0 | 0 | 12,781,278 |

| Prior Cost < 2020/21: | 2,582,314 |
|------------------------|------------|
| Future Cost > 2024/25: | 0 |
| Total Project Cost: : | 15,363,592 |

SR 207 FROM I-95 TO SR 312



| | | | 4455461 | SIS | | | |
|-----------|----------------|--------------|---------|---------------------|---------|---------|----------------------|
| Wor | rk Summary: | RESURF | ACING | | | | |
| Lea | d Agency: | FDOT | | Length: | 4.000 | | |
| Phase | Fund Source | 2020/21 | 2021/22 | 2022/23 | 2023/24 | 2024/25 | Total |
| PE | ACSL | 29,000 | 0 | 0 | 0 | 0 | 29,000 |
| PE CST | DIH DS | 122,217 0 | 0 0 | 0 2,091,960 | 0 0 | 0 0 | 122,217 2,091,960 |
| CST | DS | 0 | 0 | 2,091,900 27,070 | 0 | 0 | 2,091,980 |
| CST | SA | 0 | 0 | 932,305 | 0 | 0 | 932,305 |
| CST | DDR | 0 | 0 | 5,413,977 | 0 | 0 | 5,413,977 |
| Total | | 151,217 | 0 | 8,465,312 | 0 | 0 | 8,616,529 |

| Prior Cost < 2020/21: | 15,731 |
|------------------------|---------|
| Future Cost > 2024/25: | 0 |
| Total Project Cost: : | 8.632.2 |

3,632,260

SR 206 FROM I-95 TO ICWW BRIDGE



| Total | | 75,000 | 7,000,767 | 0 | 0 | 0 | 7,075,767 |
|-------|----------------|---------|-----------|---------|---------|---------|-----------|
| CST | DDR | 0 | 6,116,919 | 0 | 0 | 0 | 6,116,919 |
| CST | SA | 0 | 96,586 | 0 | 0 | 0 | 96,586 |
| CST | DS | 0 | 787,262 | 0 | 0 | 0 | 787,262 |
| RRU | SA | 75,000 | 0 | 0 | 0 | 0 | 75,000 |
| Phase | Fund Source | 2020/21 | 2021/22 | 2022/23 | 2023/24 | 2024/25 | Total |
| Lead | d Agency: | FDOT | | Length: | 5.415 | | |
| Wor | k Summary: | RESUR | FACING | | | | |
| | | | | | | | |

4432731

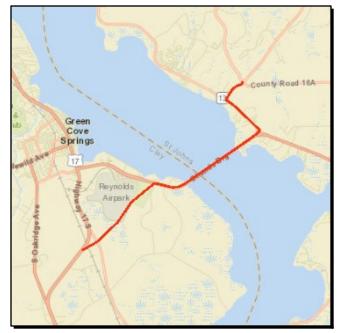
Non-SIS

| Prior Cost < 2020/21: | 161,500 |
|------------------------|----------|
| Future Cost > 2024/25: | 0 |
| Total Project Cost: | 7,237,26 |

7,237,267

FIRST COAST EXPRESSWAY (SR 23) FROM EAST OF CR 16A (SPUR) TO EAST OF CR 209

4229387 SIS



| Wor | k Summary: | | ROAD STRUCTION | | | | |
|------------------|----------------------|-------------|------------------------------|-------------|-----------------------------|---------------------|--------------------------------------|
| Lea | d Agency: | FDOT | | Length: | 6.470 | | |
| Phase | Fund Source | 2020/21 | 2021/22 | 2022/23 | 2023/24 | 2024/25 | Total |
| DSB | CFA | 0 | 342,905,173 | 0 | 0 | 0 | 342,905,173 |
| DSB PE DSB | PKBD ACNP ACNP | 0 0 0 | 44,231,644 2,878,916 0 | 0 0 0 | 1,800,000 0 1,800,000 | 0 0 1,590,041 | 46,031,644 2,878,916 3,390,041 |
| Total | | 0 | 390,015,733 | 0 | 3,600,000 | 1,590,041 | 395,205,774 |

 Prior Cost < 2020/21:</th>
 706,

 Future Cost > 2024/25:
 0

 Total Project Cost:
 395.

706,420 0 395,912,194

FIRST COAST EXPRESSWAY (SR 23) FROM I-95 (SR 9) TO US 17 (SR 15) 4229382 SIS



| Work Summary: | | 'y: NEW RC CONSTR | AD RUCTION | | | | |
|---------------|----------------|-----------------------------|---------------|---------|---------|---------|------------|
| Lea | d Agency: | FDOT | | Length: | 13.260 | | |
| Phas e | Fund Source | 2020/21 | 2021/22 | 2022/23 | 2023/24 | 2024/25 | Total |
| ROW | BNIR | 8,511,776 | 0 | 0 | 0 | 0 | 8,511,776 |
| ROW | ACNP | 3,872,027 | 0 | 0 | 0 | 0 | 3,872,027 |
| ROW | SN | 718,539 | 0 | 0 | 0 | 0 | 718,539 |
| ROW | DS | 36,451 | 0 | 0 | 0 | 0 | 36,451 |
| ROW | DDR | 12,957,248 | 0 | 0 | 0 | 0 | 12,957,248 |
| ROW | SA | 3,364,317 | 0 | 0 | 0 | 0 | 3,364,317 |
| Total | - | 29,460,358 | 0 | 0 | 0 | 0 | 29,460,358 |

| Prior Cost < 2020/21: | 156,164,155 |
|------------------------|-------------|
| Future Cost > 2024/25: | 0 |
| Total Project Cost: : | 185,624,513 |

FIRST COAST EXPRESSWAY (SR 23) FROM I-95 TO EAST OF CR 16 4229388 SIS



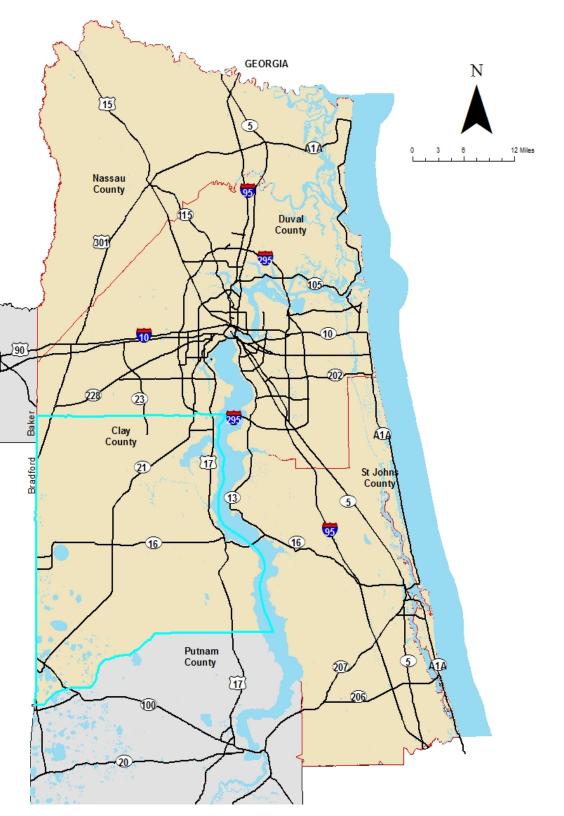
| Wor | k Summary: | NEW ROAD CONSTRUCTION | | | | | |
|-------|----------------|--------------------------|---------|-------------|-----------|-----------|-------------|
| Lea | d Agency: | FDOT | | Length: | 15.004 | | |
| Phase | Fund Source | 2020/21 | 2021/22 | 2022/23 | 2023/24 | 2024/25 | Total |
| PE | ACNP | 230,000 | 0 | 2,573,172 | 0 | 0 | 2,803,172 |
| DSB | DI | 0 | 0 | 63,714,481 | 0 | 0 | 63,714,481 |
| DSB | ACNP | 0 | 0 | 52,730,444 | 2,960,000 | 1,359,765 | 57,050,209 |
| DSB | PKBD | 0 | 0 | 223,596,925 | 2,960,000 | 1,704,770 | 228,261,695 |
| RRU | PKBD | 0 | 0 | 1,750,000 | 0 | 0 | 1,750,000 |
| RRU | ACNP | 0 | 0 | 1,750,000 | 0 | 0 | 1,750,000 |
| Total | | 230,000 | 0 | 346,115,022 | 5,920,000 | 3,064,535 | 355,329,557 |

 Prior Cost < 2020/21:</th>
 498

 Future Cost > 2024/25:
 0

 Total Project Cost:
 355

0 355,330,055



Questions?

